

7606 Dashwood Dr Houston, TX 77036 NEC DASHWOOD DR & FONDREN RD

### LEASING INFORMATION

**Kate Davis** 

☐ 713.659.3131, ext. 111



### **HIGHLIGHTS**

- Newly remodeled in 2019, modern design
- New canopy, bright lighting
- Pylon signage facing Fondren
- Near affluent Bellaire area and Chinatown
- Near PlazAmericas Mall (recently purchased by Baker Katz, major renovations coming soon)
- Plentiful parking available
- Nearby apartment complexes

#### SIZE

- Building: 13,200 SF
- Land: .85 Acres







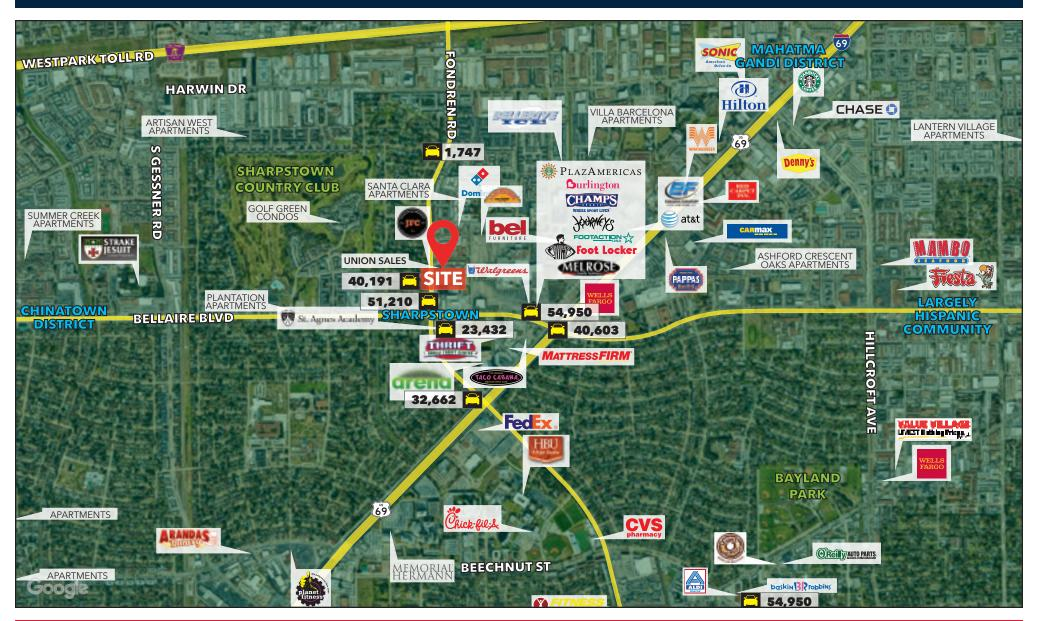
X 1 1 1

7606 Dashwood Dr Houston, TX 77036 NEC DASHWOOD DR & FONDREN RD

### LEASING INFORMATION

Kate Davis

☐ 713.659.3131, ext. 111





7606 Dashwood Dr Houston, TX 77036 NEC DASHWOOD DR & FONDREN RD

### LEASING INFORMATION

**Kate Davis** 

 $\bowtie$  kdavis@davisholdingslp.com  $\oplus$  davisholdingslp.com

☐ 713.659.3131, ext. 111



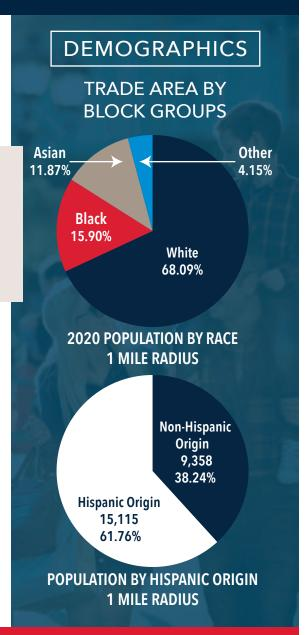


LEASING INFORMATION

Kate Davis

7606 Dashwood Dr Houston, TX 77036 NEC DASHWOOD DR & FONDREN RD

	RADIUS	1 MILE		2 MILE		5 MILE	
ŤŤ	Population 2025 Projection 2020 Estimate 2010 Census Growth 2020 - 2025 Growth 2010 - 2020	25,295 24,473 22,166 1 3.36% 10.41%		130,780 126,412 13,818 3.46% 11.07%		617,602 597,681 542,423 3.33% 10.19%	
Ť	2020 Population By Race White Black Am. Indian & Alaskan Asian Hawaiian & Pacific Island Other	24,473 16,664 3,890 416 2,904 70 529	68.09% 15.90% 1.70% 11.87% 0.29% 2.16%	126,412 87,767 18,257 3,142 14,149 308 2,790	69.43% 14.44% 2.49% 11.19% 0.24% 2.21%	<b>597,681</b> 390,687 116,523 8,399 68,284 827 12,961	65.37% 19.50% 1.41% 11.42% 0.14% 2.17%
ŤŤ	<b>Population by Hispanic Origin</b> Non-Hispanic Origin Hispanic Origin	<b>24,473</b> 9,358 15,115	38.24% 61.76%	<b>126,412</b> 44,849 81,563	35.48% 64.52%	<b>597,681</b> 333,661 264,020	55.83% 44.17%
\$,	2020 Population by Education Some High School, No Diploma High School Grad (Incl Equivalency) Some College, No Degree Associate Degree Bachelor Degree Advanced Degree	2,675 3,081 3,435 772 1,318 401	22.90% 26.37% 29.40% 6.61% 11.28% 3.43%	<b>44,231</b> 11,291 11,959 11,556 3,222 4,644 1,559	25.53% 27.04% 26.13% 7.28% 10.50% 3.52%	185,433 48,073 50,192 48,042 12,046 19,361 7,719	25.92% 27.07% 25.91% 6.50% 10.44% 4.16%
Ťì	2020 Average Household Size	2.70		3.10		3.10	
	<b>Households</b> 2025 Projection 2020 Estimate	6,681 6,454		22,367 21,811		92,915 90,068	
<b>Q</b>	Income 2020 Avg Household Income 2020 Med Household Income	\$56,306 \$45,531		\$63,152 \$52,248		\$68,586 \$53,036	
	<b>2020 Occupied Housing</b> Owner Occupied Renter Occupied	<b>8,714</b> 2,621 6,093	30.08% 69.92%	<b>43,707</b> 11,004 32,703	25.18% 74.82%	<b>233,325</b> 82,544 150,781	35.38% 64.62%



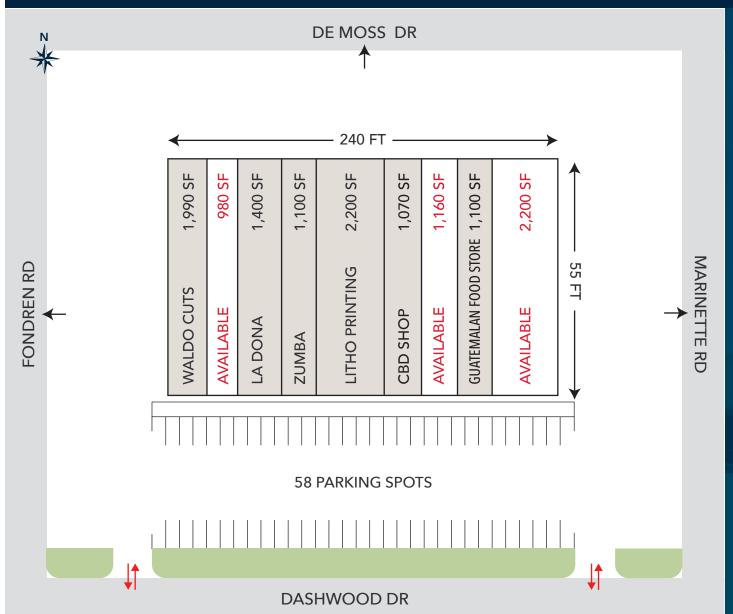


LEASING INFORMATION

Kate Davis

☐ 713.659.3131, ext. 111

7606 Dashwood Dr Houston, TX 77036 NEC DASHWOOD DR & FONDREN RD



### SITE PLAN

- **AVAILABLE**
- **LEASE PENDING**
- **EXECUTED**

#### **AVAILABLE SQ FT**

- 980 SF
- 1,160 SF
- 2,200 SF

#### **TOTAL GLA**

- Building: 13,200 SF
- Land: .85 Acres